

Volga River Recreation Area Upper Lima 5K

42.896285, -91.767353 10225 Ivy Road, Fayette, IA 52142

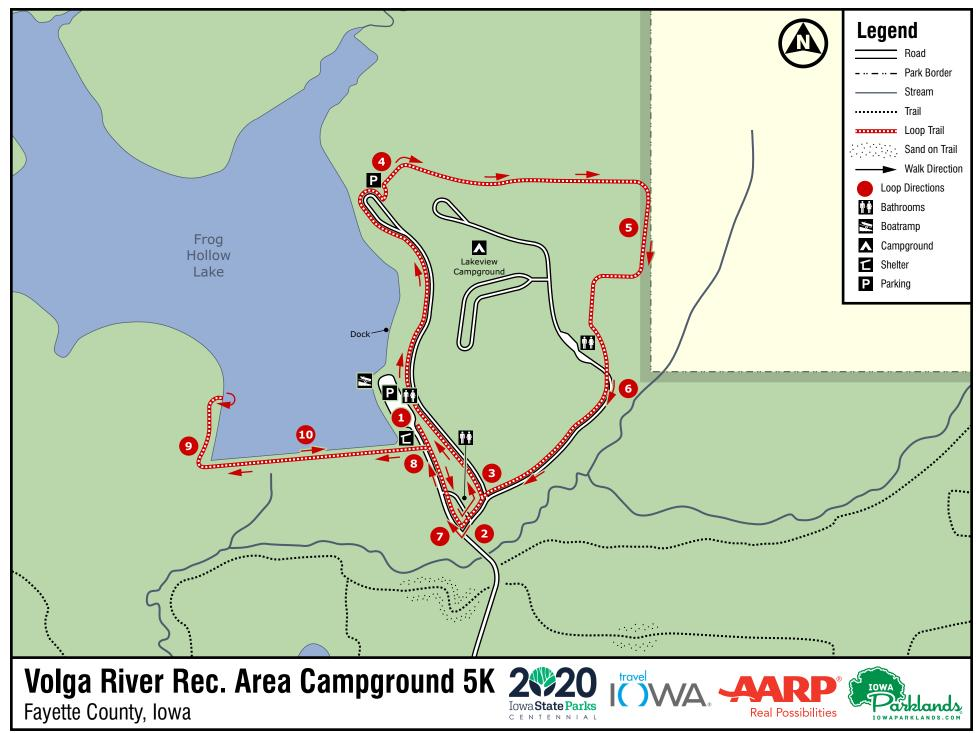
5K WALK DIRECTIONS

Remote start location:

- From the park office return to Ivy Road.
- Turn right onto Ivy Road and go about 1.4 miles to a T-intersection.
- Turn left onto I Ave toward lake campground boat ramp to parking area.

With your back to the restrooms:

- **1.** L through parking lot and out to road pass 2nd parking lot and restrooms cross road that goes to campgrounds.
- **2.** L onto next trail going into the trees Upper Lima Trail gradual uphill
- **3.** L at first intersection pasture trail on right is an options and it returns to main trail
- 4. L when pasture returns to mail trail



Volga River Recreation Area Campground 5K

42.896285, -91.767353 10225 Ivy Road, Fayette, IA 52142

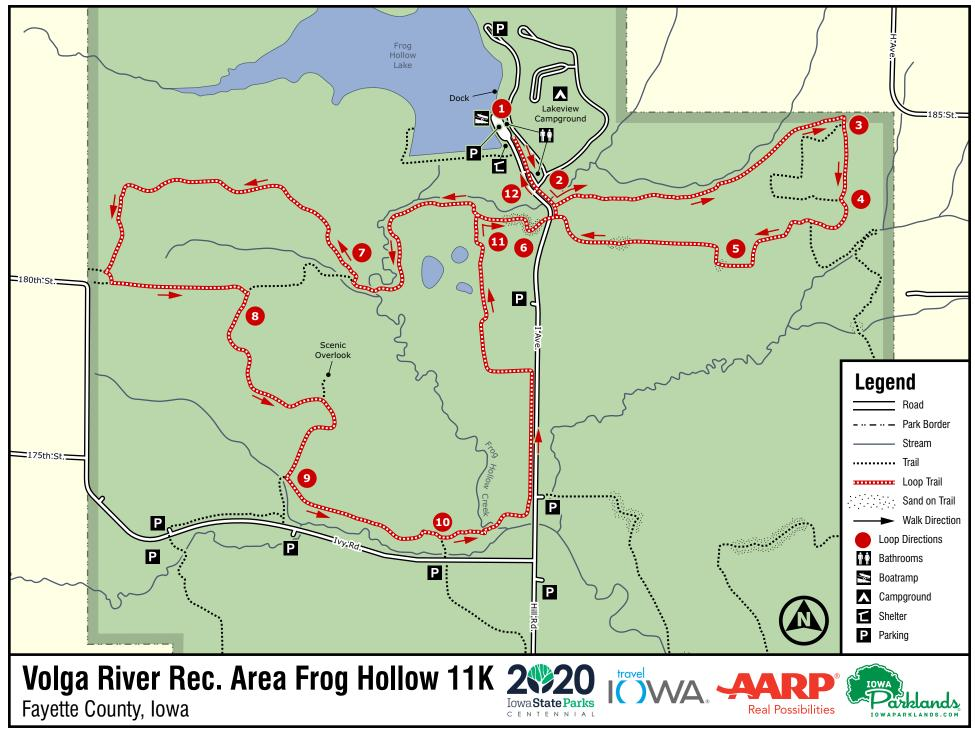
5K WALK DIRECTIONS

Remote start location:

- From the park office return to Ivy Road.
- Turn right onto Ivy Road and go about 1.4 miles to a T-intersection.
- Turn left onto I Ave toward lake campground boat ramp to parking area.

With your back to the restroom

- **1.** Left through parking lot and out to road pass 2nd parking lot and 2nd restroom
- 2. Left on campground road
- **3.** Left at next intersection. Follow park road with a few glimpses of Frog Hollow Lake; once in parking lot stay on upper level
- **4.** Right at the end of the parking lot into the trees; uphill on crushed rock trail; path turns into grass as you stay to the left
- **5.** Follow trail as it curves right, right and then left; there will be a picnic area with restrooms on your right
- **6.** Left onto park road and continue straight past first intersection
- **7.** Right onto second park road passing parking lot and restrooms
- 8. Left at shelter walking onto the dam levy
- **9.** Right as the trail curves into the woods and walk to lake's edge with a beautiful view of Frog Hollow Lake
- **10.** Retrace your steps back to parking lot Start/Finish



Volga River Recreation Area Frog Hollow 11K

42.896285, -91.767353 10225 Ivy Road, Fayette, IA 52142

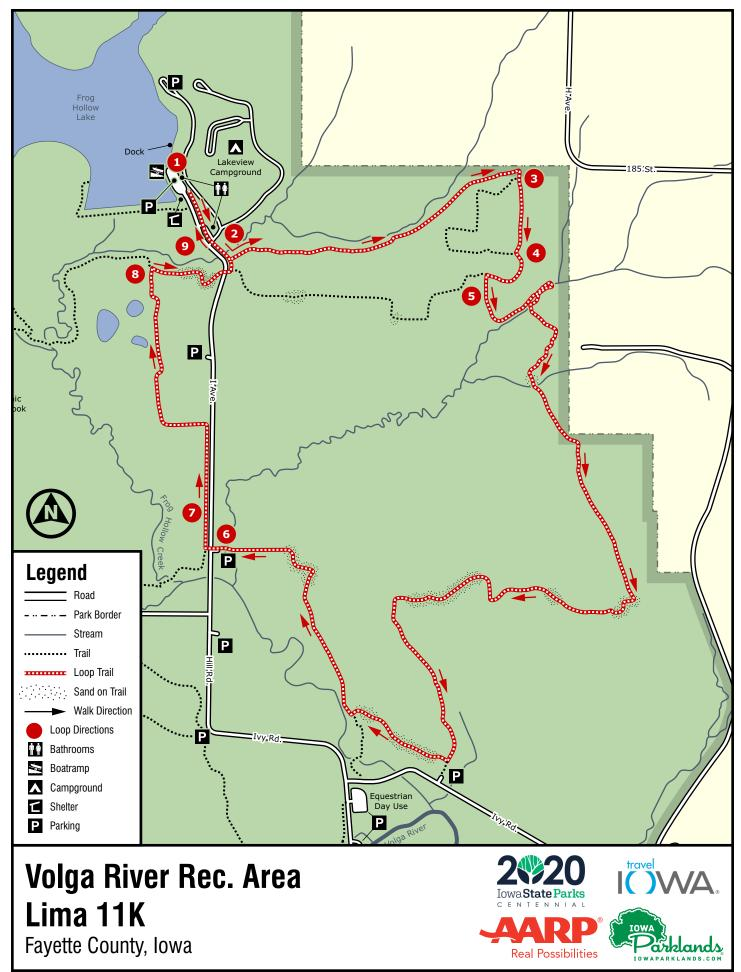
11K WALK DIRECTIONS

Remote start location:

- From the park office return to Ivy Road.
- Turn right onto Ivy Road and go about 1.4 miles to a T-intersection.
- Turn left onto I Ave toward lake campground boat ramp to parking area.

With your back to the restrooms

- **1.** Left through parking lot and out to road; pass 2nd parking lot and restroom; pass road to campground
- **2.** Left onto next trail going into the trees; Upper Lima Trail gradual uphill
- **3.** Left at first intersection; pasture off to the right
- 4. Left when pasture returns to main trail
- **5.** Right when you get to the three way intersection Lima Trail; curve left a rock pile; trail becomes sandy; straight across road
- **6.** Right at first intersection; now on Frog Hollow Trail; staying left
- 7. Right onto Orchard Trail
- **8.** Right at next intersection returning to Frog Hollow Trail
- 9. Left at next intersection stay on Frog Hollow Trail
- 10. Left onto Prairie Trail
- 11. Right at next intersection
- **12.** Left onto park road; pass campground road; pass parking lot and restrooms; return to Start/Finish



Volga River Recreation Area Lima 11K

42.896285, -91.767353 10225 Ivy Road, Fayette, IA 52142

11K WALK DIRECTIONS

Remote start location:

- From the park office return to Ivy Road.
- Turn right onto Ivy Road and go about 1.4 miles to a T-intersection.
- Turn left onto I Ave toward lake campground boat ramp to parking area.

With your back to restrooms

- **1.** Left through parking lot and out to road; pass 2nd parking lot and 2nd restroom; pass road to campgrounds
- 2. Left onto next trail going into trees; Upper Lima Trail gradual uphill
- 3. Left at first intersection pasture off to the right
- **4.** Left when pasture returns
- **5.** Left when you get to the three way intersection of the Lima Trail wandering through the trees and very picturesque
- 6. Cross Road
- 7. Right onto Prairie Trail
- 8. Right at trail intersection
- **9.** Left onto park road, curving left; pass campground road; pass restrooms and parking lot; and return to Start/Finish.